# 467-469 M ST NW

## WASHINGTON DC 20001

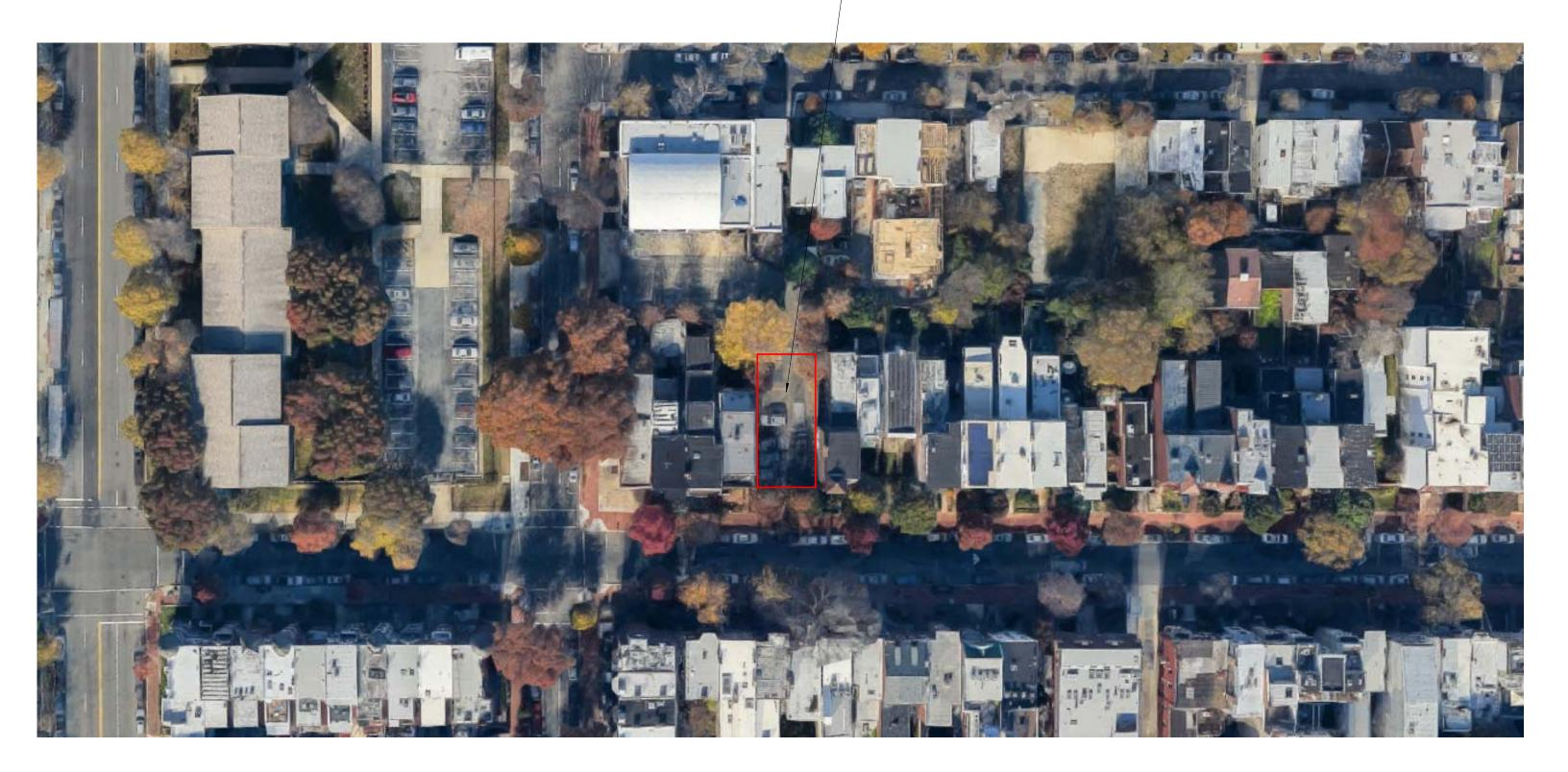
SHEET INDEX - PT ARCHITECTURAL				
SHEET #	SHEET NAME			
PT1.1	COVER			
PT1.2.1	AERIAL MAP			
PT1.3.1	ZONING MAP			
PT1.4.1	ZONING ANALYSIS & UNIT COUNT			
PT1.4.2	ZONING ANALYSIS & UNIT COUNT			
PT1.5.1	EXISTING PHOTOGRAPHS - FRONT			
PT1.5.2	EXISTING PHOTOGRAPHS - REAR			
PT1.5.3	EXISTING PHOTOGRAPHS - STREET VIEW			
PT2.1	3D PERSPECTIVE			
PT2.2	PRECEDENT IMAGES			
PT3.1	PLANS			
PT3.2	PLANS			
PT3.3	PLANS			
PT3.4	PLANS			
PT3.5	PLANS			





## PT1.1

### SITE



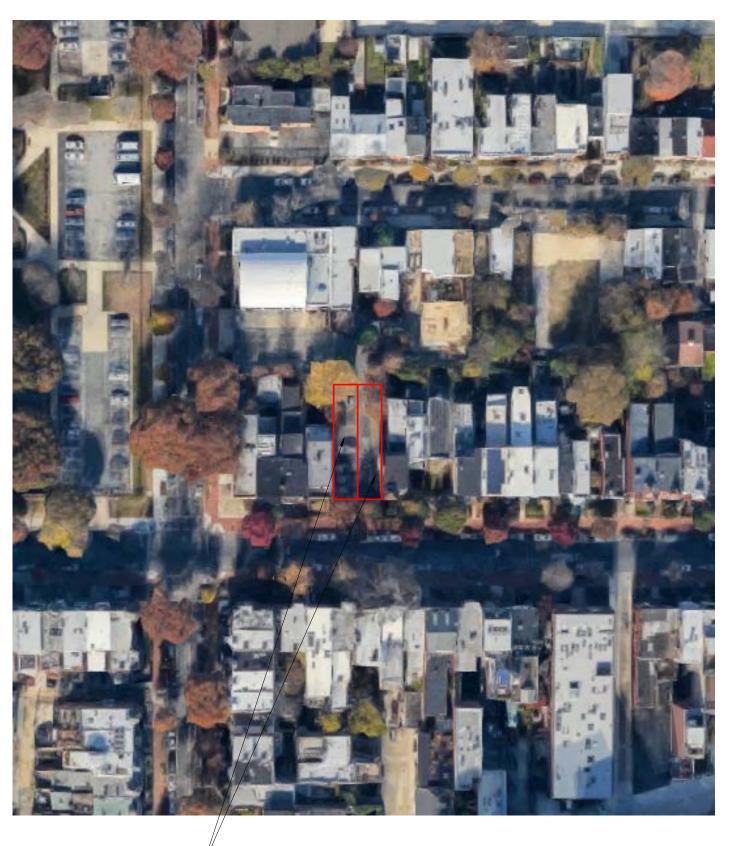


HPRB DESIGN SET 06.19.2018 AERIAL MAP

SITE

## PT1.2.1





### - PROPOSED SITES, SUBDIVIDED -FROM LOT 166



HPRB DESIGN SET 06.19.2018 ZONING MAP

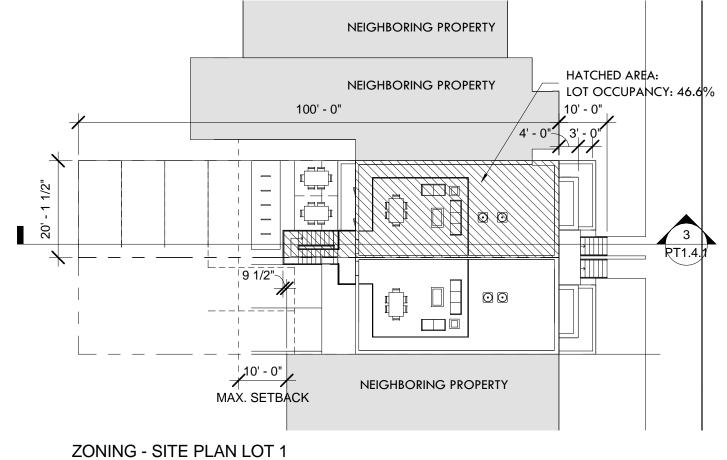
## PT1.3.1

### ZONING ANALYSIS

#### SITE INFORMATION

ZONE: RF-1 SQUARE: 0513 LOT: 0166 (SUBDIVIDED) P'ROJECT ADDRESS: 467 M ST NW, Washington, DC 20001 HISTORIC: MOUNT VERNON SQUARE HISTORIC DISTRICT

	ALLOWABLE (RF-1)	EXISTING	PROPOSED
LOT SIZE	2012.5 FT <sup>2</sup>	2012.5 FT <sup>2</sup>	2012.5 FT <sup>2</sup>
LOT OCCUPANCY	60% MAX	0%	46.6% (937 SF <sup>2</sup> )
FAR	N/A	N/A	N/A
REAR YARD SETBACK	20' - 0" MIN	N/A	50' - 8"
NEIGHBOR SETBACK	10' - 0" MAX	N/A	0' - 9 <sup>1</sup> / <sub>2</sub> "
BUILDING HEIGHT	3 STORIES / 35' - 0"	N/A	3 STORIES / 35' - 0"
OPEN COURT	N/A	N/A	N/A
CLOSED COURT	N/A	N/A	N/A
RESIDENTIAL PARKING	1 SPACE/ 2 UNITS	1 SPACE	1 SPACE / 2 UNITS
PENTHOUSE	MAX HEIGHT 12' - 0"	N/A	N/A



1" = 20'-0"



ZONING - SECTION 1

1" = 20'-0"



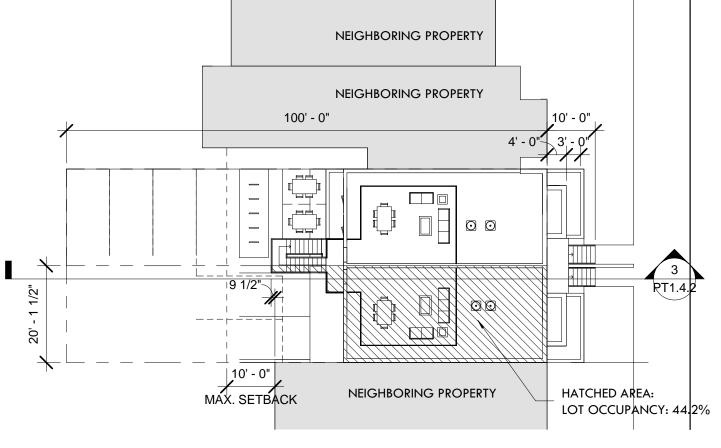
## PT1.4.1

### ZONING ANALYSIS

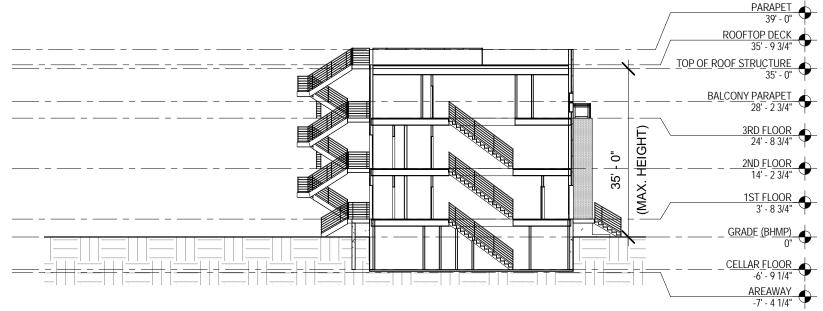
#### SITE INFORMATION

ZONE: RF-1 SQUARE: 0513 LOT: 0166 (SUBDIVIDED) P'ROJECT ADDRESS: 467 M ST NW, Washington, DC 20001 HISTORIC: MOUNT VERNON SQUARE HISTORIC DISTRICT

	ALLOWABLE (RF-1)	EXISTING	PROPOSED
LOT SIZE	2012.5 FT <sup>2</sup>	2012.5 FT <sup>2</sup>	2012.5 FT <sup>2</sup>
LOT OCCUPANCY	60% MAX	0%	44.2% (890 FT <sup>2</sup> )
FAR	N/A	N/A	N/A
REAR YARD SETBACK	20' - 0" MIN	N/A	50' - 8"
NEIGHBOR SETBACK	10' - 0" MAX	N/A	0' - 9 <sup>1</sup> / <sub>2</sub> "
BUILDING HEIGHT	3 STORIES / 35' - 0"	N/A	3 STORIES / 35' - 0"
OPEN COURT	N/A	N/A	N/A
CLOSED COURT	N/A	N/A	N/A
RESIDENTIAL PARKING	1 SPACE/ 2 UNITS	1 SPACE	2 SPACES / 2 UNITS
PENTHOUSE	MAX HEIGHT 12' - 0"	N/A	N/A



ZONING - SITE PLAN LOT 2 1" = 20'-0"



ZONING - SECTION 2 1" = 20'-0"



HPRB DESIGN SET 06.19.2018

ZONING ANALYSIS & UNIT COUNT

## PT1.4.2







467-469 M Street NW Washington, DC 20001 HPRB DESIGN SET 06.19.2018 EXISTING PHOTOGRAPHS - FRONT

PT1.5.1





HPRB DESIGN SET 06.19.2018 EXISTING PHOTOGRAPHS - REAR



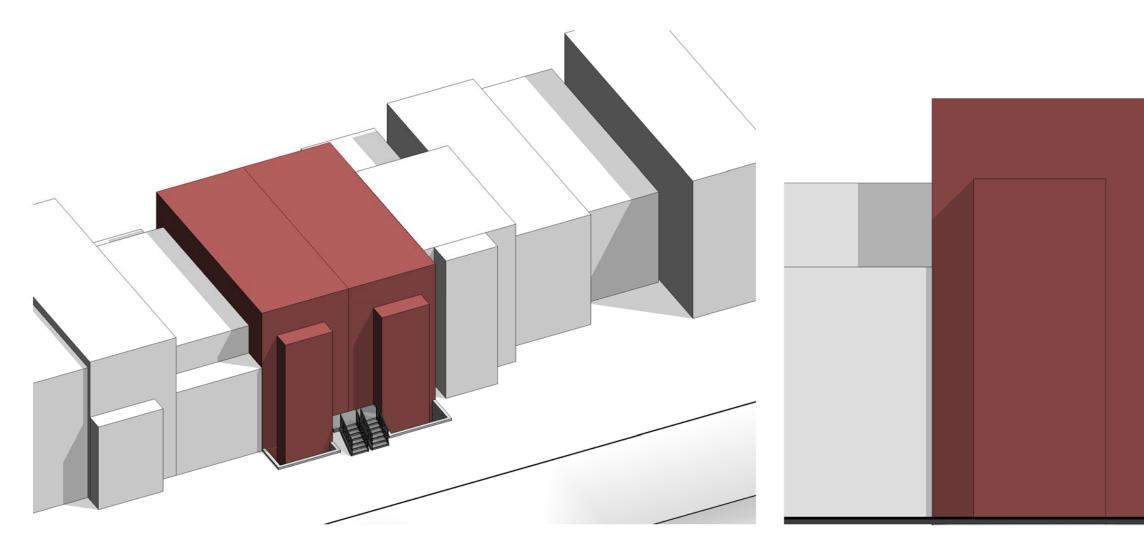


### NEIGHBORING BUILDING



## NEIGHBORING BUILDING


PT1.5.3 Т



MASSING BIRDS EYE

MASSING STREET ELEVATION











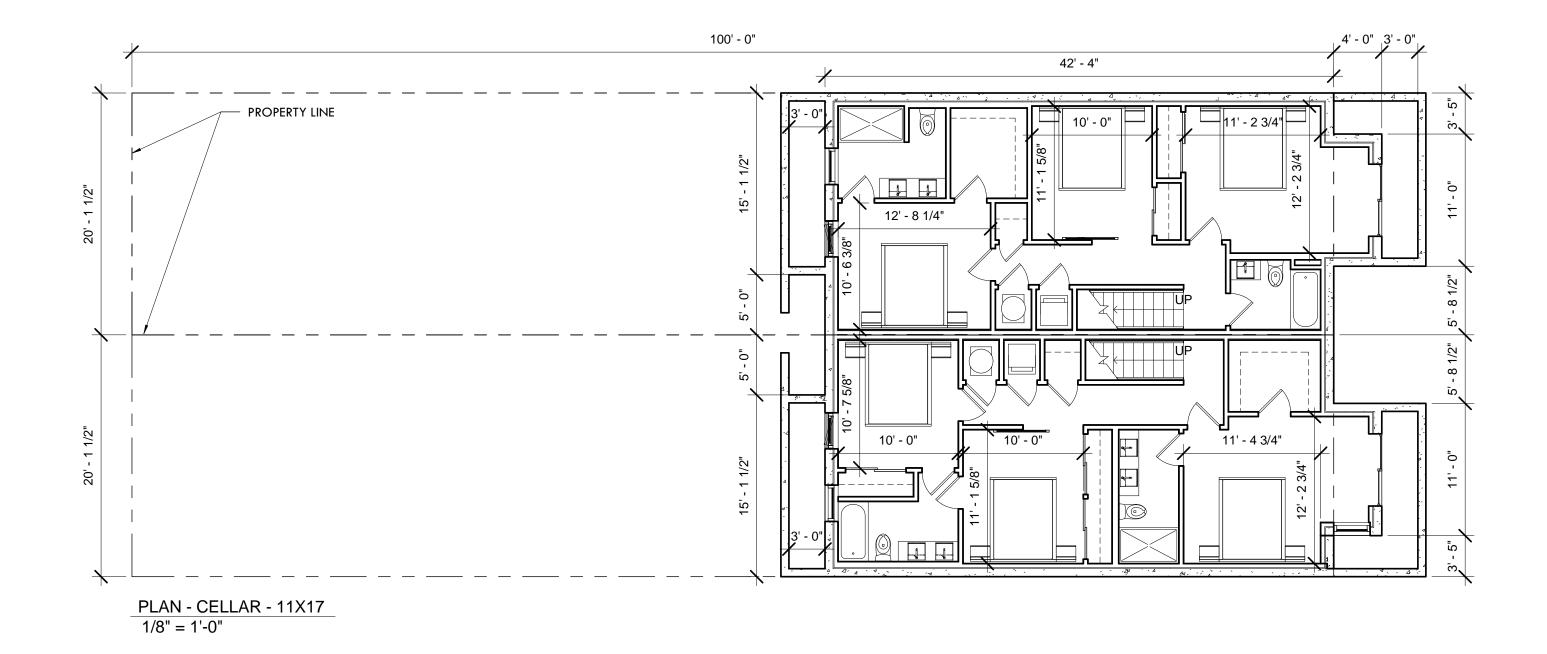




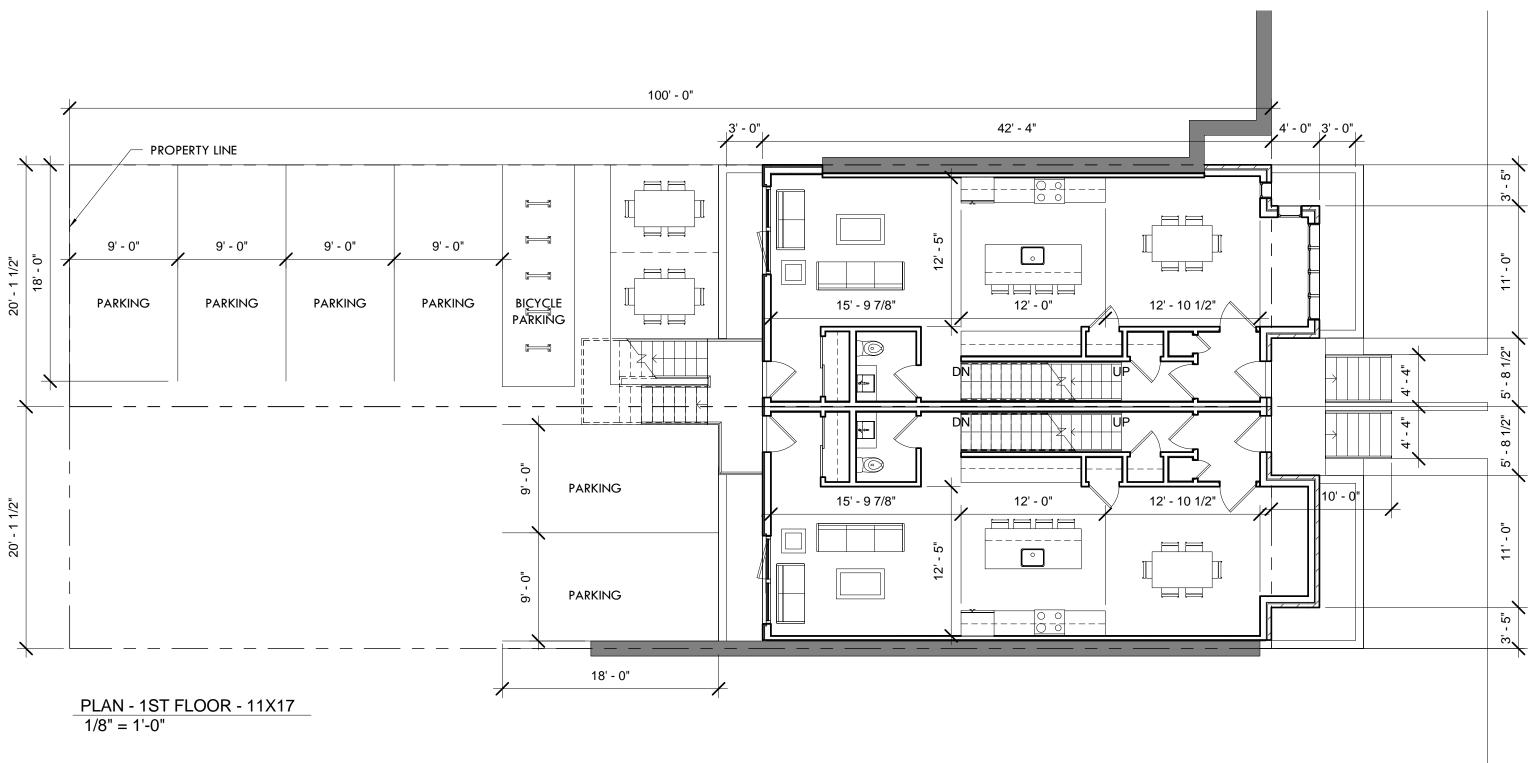




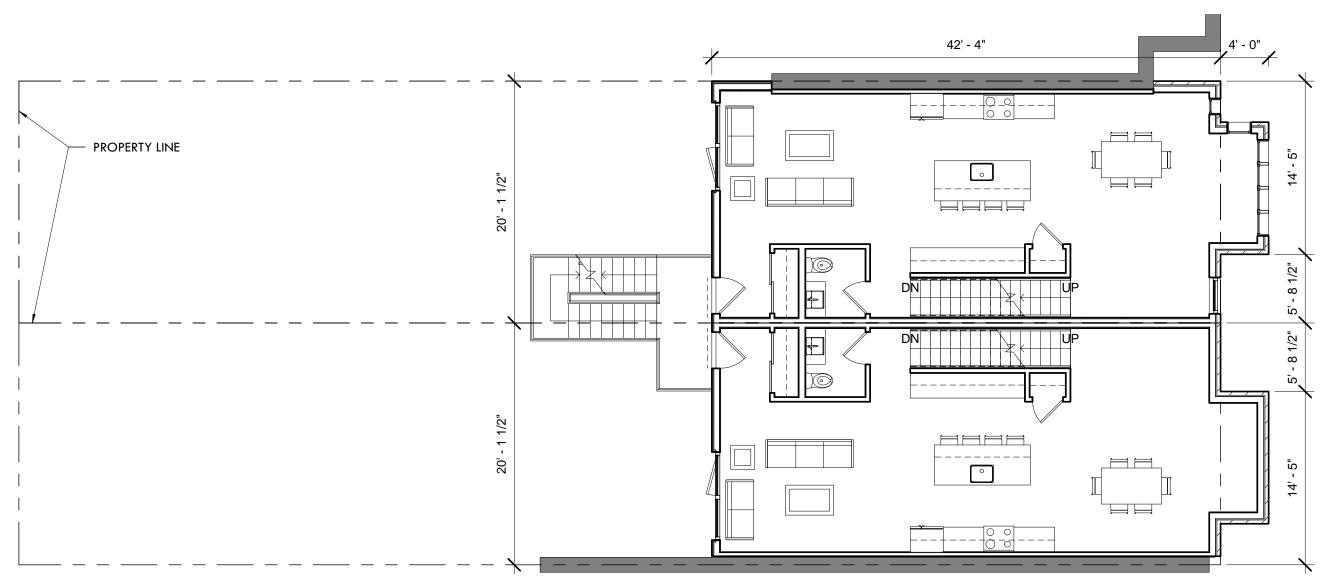
467-469 M Street NW Washington, DC 20001 HPRB DESIGN SET 06.19.2018 PRECEDENT IMAGES





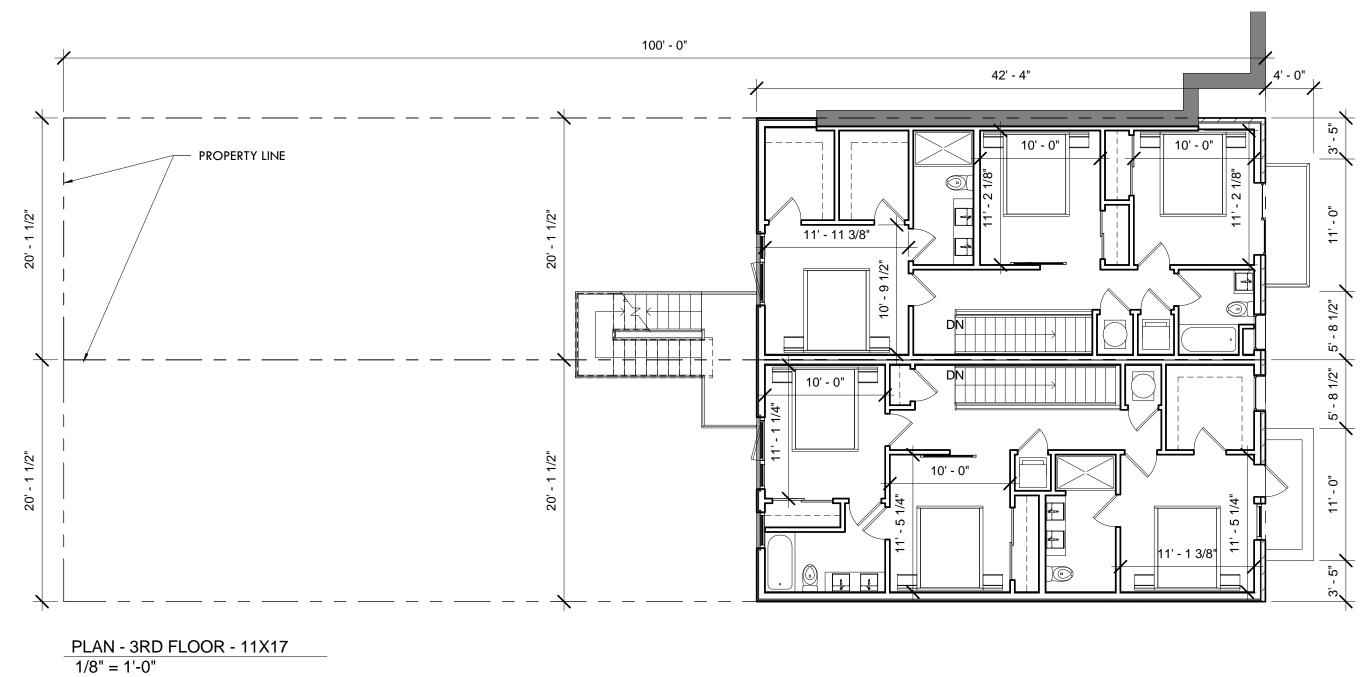






PLAN - 2ND FLOOR - 11X17 1/8" = 1'-0"







PT3.4

